

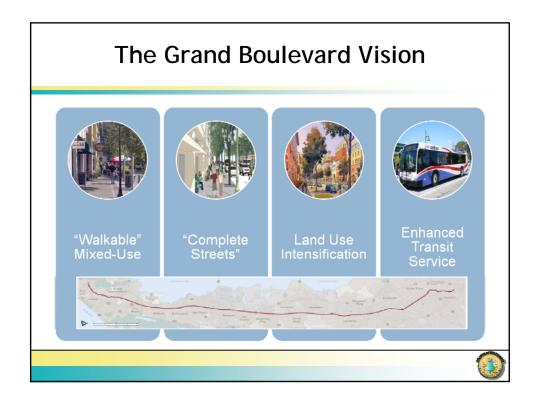
The Assignment

The Purpose:

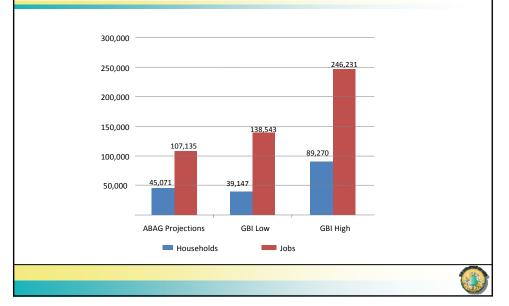
Making the Case for Transformation of the Corridor into the Grand Boulevard

The Analysis:

- Estimate Potential Growth on the Corridor
- Profile Transformational Projects
- Measure the Fiscal and Other Benefits of Transformation
- Visualize and Study the Physical Implications of Transformation

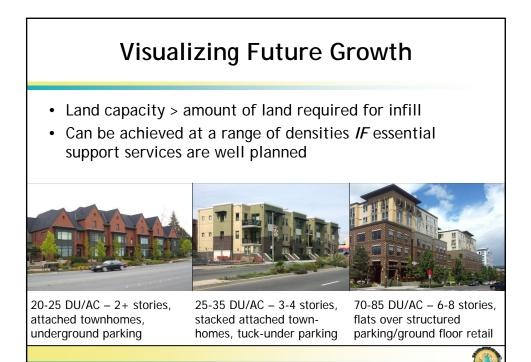


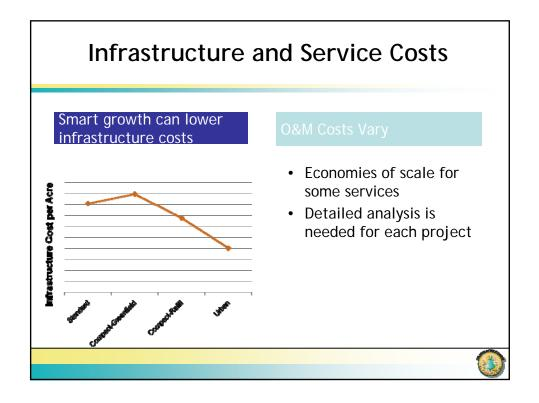
Growth Scenarios Forecast Substantial New Housing & Employment on Corridor



The Corridor Can Accommodate Future Growth

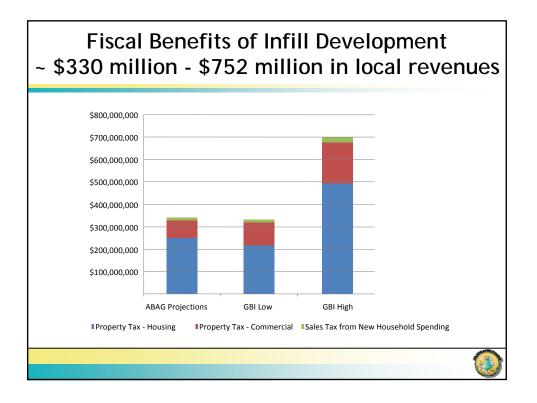
- Estimated household growth would require between 900 and 2,200 acres of land assuming net density of 45 du/acre
- Future development will likely occur at a range of densities
- The corridor can accommodate significant employment growth.
- Estimates of underutilized properties on the Corridor range from 2,200 to 7,000 acres

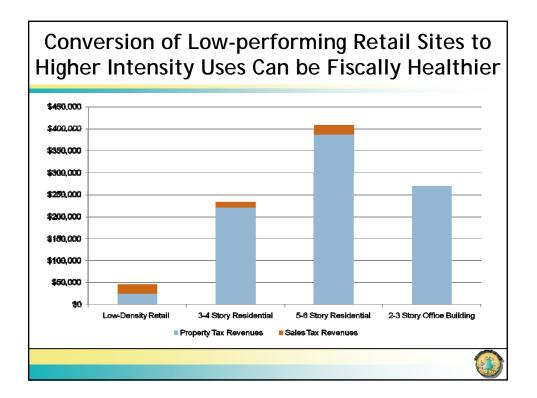


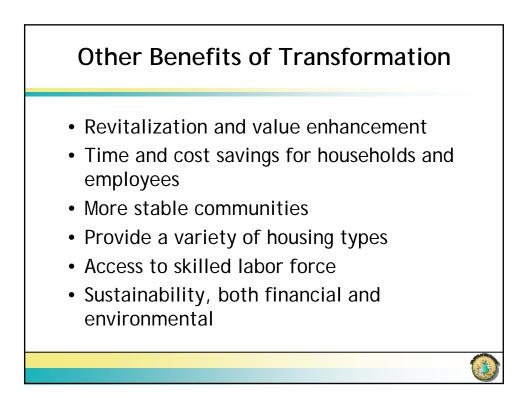



Municipal Service and Infrastructure Costs

- O&M service costs for compact, infill development are generally lower than for low-density "sprawl" development
- Some of the incremental O&M costs incurred from new housing and businesses could be offset by the large revenue increases
- Further analysis is needed at the municipal level to accurately determine the net fiscal impact








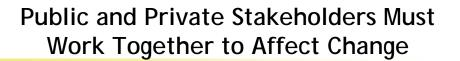




Greater density reduces the unit cost of service







- Cities and Special Districts: land use issues; support services
- Transit Agencies: mobility
- Investor Community: confidence in the vision; capital
- **Development Community**: convert the vision to reality

